
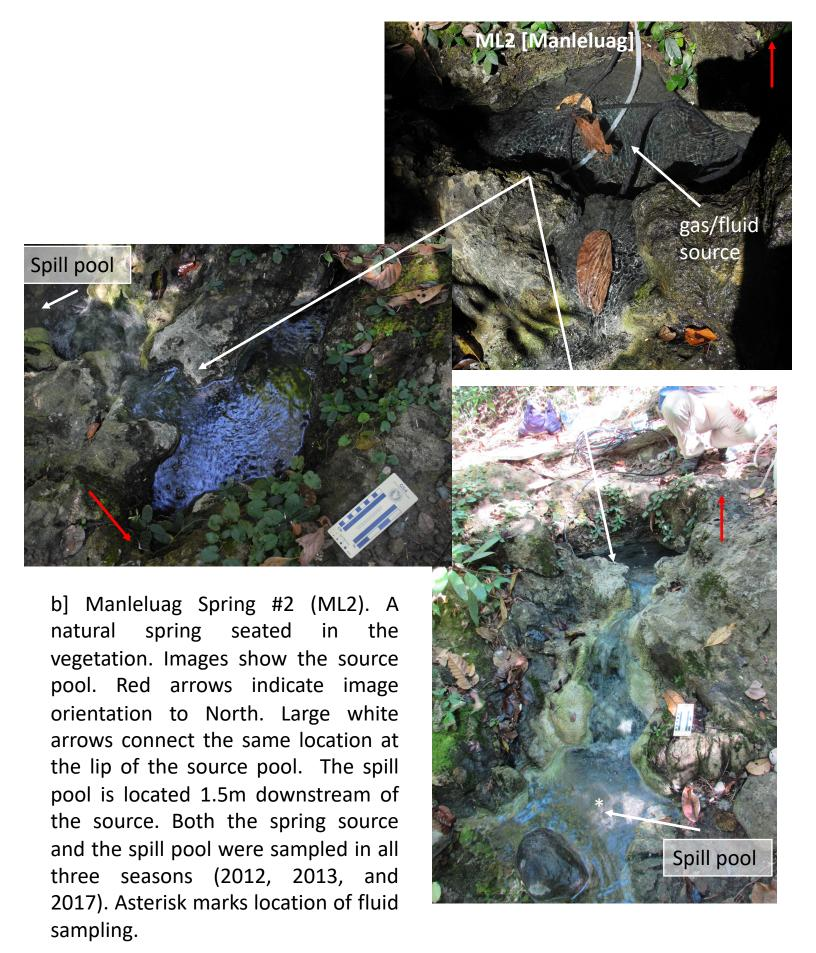




a] Manleluag Spring #1 (ML1). Cistern Pool - a natural spring surrounded by a cistern. The spring source (0m) and associated sediments were sampled in all three seasons (2012, 2013, and 2017). Asterisk marks location of fluid sampling.




















~10cm source, by minor pool


e] Poon Bato region, and pool 'PB1.' Images are from 2012. Asterisk marks location of fluid sampling.




f] This upper area of PB1 was all that remained of the site in 2013 - high rains/river covered the rest.










i] Governor's spring (GS) source pool locations. GS is a high flow, natural spring situated on the flank of a hillside, with an extensive runoff channel. Site was sampled in 2017. White, 5cm scale bar is shown in upper image. Asterisk marks location of fluid sampling (sample at source taken under the escarpment).



j] Governor's spring (GS) outflow locations. Site was sampled in 2017. Asterisk marks locations of fluid sampling.









k] North West Dugout locations (NWD). Site is a man made pit, in-filled with groundwater. The surface of the pool and runoff are high flow (bottom of the pool may be low flow). Site was sampled in 2017. Arrows connect images showing the same positions. Asterisk marks location of fluid sampling.









I] Pinaduguan Falls (PF) sample locations. Site is natural, low flow, uncapped and was sampled in 2017. Asterisk marks locations of fluid sampling (tubing shows location for Pig snout pool).



m] Mainit Falls location (MF). Small natural seep at the side of a bathing pool complex. Bathing pools are fed by the source waters. Fluid runs along the lip of the bathing pool, with obvious biofilms. Area was sampled in 2012, dry season.

